

#### LASSEN COUNTY SHERIFF'S OFFICE

1415 Sheriff Cady Lane Susanville, CA 96130

**Administration** Phone: (530) 251-8013 Fax: (530) 251-2884 **Dispatch** Phone: (530) 257-6121 Fax: (530) 257-9363 **Civil**Phone: (530) 251-8014
Fax: (530) 251-2884

Adult Detention Facility Phone: (530) 251-5245 Fax: (530) 251-5243

Dean F. Growdon Sheriff - Coroner

## PUBLIC NOTICE – DIXIE FIRE 8/22/2021 11AM EVACUATION ORDER AND WARNINGS REDUCED FOR SOME AREAS

The emergency alert zone map can be accessed at: <a href="mailto:community.zonehaven.com">community.zonehaven.com</a>

Residents should be aware that changing conditions in fire activity may cause this area to escalate back to a mandatory evacuation order at any time. If you have evacuated large animals and vehicles, please keep them out of the area.

### Mandatory Evacuation Orders have been reduced to Evacuation Warnings for Residents only in the following areas:

- Clear Creek, Westwood, and Pine Town area south of Hwy 36 from the Lassen County line east to Moonlight Ranch Rd. including the "Y" Market and the Fuel Good Gas Station and Market. Hwy 36 remains closed. Take Hwy 44 to County Rd. A-21 to return home. These are Zones LAS-E020, LAS-E023, LAS-E027-B, LAS-E029-B
- South of Hwy 36 from Devil's Corral east to Britt Ln and Thumper Hill and south to Cheney Creek Rd Zone LAS-E016-B
- Bizz Johnson Trail area south of Hwy 36 from Thumper Hill east to Miller Crossing and south to Bauer Rd Zone LAS-016-E and LAS-016-D
- Janesville and Milford east of Hwy 395 from A3/Standish Buntingville Rd south to the Flux Rd intersection Zone LAS-E011-B

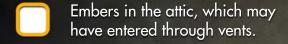
#### Evacuation Warnings have been lifted for:

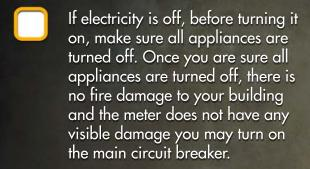
- Lake Forest Estates and Eagle Lake Road A1 from Hwy 36 north to the County Access gate and east to Prattville Rd and north to Paiute Creek Zone LAS-E032 & LAS-E033
- The area west of Richmond Rd and south of Hwy 36 from Thumper Hill east to S Weatherlow St and south to Gold Run Rd Zone SVL-E012 and SVL-E014, LAS-E016-F, LAS-E016-C
- Diamond Mountain area from Forest Service Rd 29NO2 south to the Lassen County line Zone LAS-E014-I and LAS-E014-F
- West of Richmond Rd from Gold Run Rd south to Childrens Rd but not including roads immediately adjacent to the Golf Course Zone LAS-E014-H, LAS-E014-G, LAS-E014E

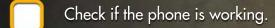
A dumpster will be available at the Weswood Visitor Center on the corner of 3<sup>rd</sup> and Ash Streets for trash disposal. Lassen Rural Bus will make transportation available to residents in front of the gym at Lassen Community College at 11am. The Lassen County Animal Shelter is open from 9am to 3pm Monday thru Friday and at 11am today to pick up your animals. Call (530)252-6047 with questions.

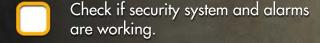
The following are instructions for residents returning home after wildfire:

# WHEN YOU HAVE SECURED SAFETY OUTSIDE YOUR HOME, CHECK INSIDE FOR FIRE OR FIRE DAMAGE









Use flashlights to help inspect your home and surrounding area.

## AFTER CHECKING YOUR PROPERTY CONTINUE TO USE CAUTION AND NOTE OUTDOOR CONDITIONS:

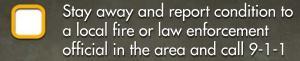
Trees & poles with deep charring, particularly if still smoking should be considered hazardous.

Smoldering holes in the ground can be full of hot coals.

White ash is evidence of hot

## IF YOU FIND ANY OF THESE CONDITIONS:

#### FIRE & OTHER EMERGENCIES



#### DAMAGED UTILITY EQUIPMENT

Report electrical problems and damaged equipment to your local utility.

#### **GAS LEAKS**

Report gas problems and damaged equipment to your local utility.

## TO LEARN MORE ABOUT WILDFIRE PREPAREDNESS VISIT:







ReadyForWildfire.org

#### RETURNING HOME AFTER A

## WILDFIRE



Once a wildfire has burned through an area, many dangers may remain.

Follow these precautions when returning home.

THANK YOU FOR YOUR COOPERATION.



## WHEN DRIVING TO YOUR PROPERTY CHECK FOR:

## AT YOUR PROPERTY, CHECK FOR FIRE OR FIRE DAMAGE

#### IF YOUR SERVICES ARE OFF, CHECK FOR BURNED SERVICE EQUIPMENT & FACILITIES:

Trees, brush, and rocks which may be weakened or loosened by fire.

Trees and brush weakened by fire may lose limbs or fall.

Rocks loosened by fire may roll and crumble. If rocks have rolled down a slope expect more to follow.

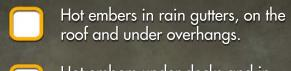
Debris or damage from fire on roads and driveways.

Debris on the road near your home and in your driveway.

Clearing the debris to the edge of your driveway and removing it later will help keep your home safe from fire.

Utility poles weakened by fire.





Hot embers under decks and in crawl spaces.

Hot embers in wood piles, debris piles and lawns.

If well or pump-house is in working order.

If your electrical service has not been interrupted you may continue to use your power for such things as pumping water, etc.

Is there damage to the gas meter, gas lines, or propane tank? If there is **ANY** visible damage **DO NOT** attempt to repair or turn on these services. Call your local propane company or utility.

Look at the electric meter. If there is any visible damage **DO NOT ATTEMPT** to turn the breaker on.

If there are electrical wires on the ground **STAY CLEAR** and contact your local utility immediately.